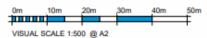

23/00867/FM



Proposed Block Plan







Rev	Description	Ву	Chk	Date
P1	Updated Site Boundaries	CH	AB	18/04/23
		-		
		-		
		-		

DEAWNOS, ALL DIMENSION ARE NOMINAL AND MUST BE CHECKED ON SITE, ALL DRAWNOS ARE COPYRIGHT OF DARWIN GROUP LID AND CANNOT BE REPRODUCED WITHOUT WRITTEN CONSENT OF DARWIN GROUP LID.

F THERE ARE ANY DISCREPANCES WITH ANY INFORMATION PROVIDED, IT IS THE CONTRACTORS RESPONSIBLITY TO NOTIFY DARWIN GROUP LTD IMMEDIATELY.

TEL: 01939 252900

PROJECT TITLE ADDRESS

Nar Ouse Way, King's Lynn, Norfolk, PE30 581 Kings Lynn Health Hub

DRAWING TITLE

Proposed Block Plan

DRAWING REFERENCE								
180629	DGL	01	0	0	DR		Α	1160
MORET	овсиитов	VOLUME	u	VIII.	THE	L	101	NAMES
INITIAL ISSUE DATE INITIAL ISSUE BY INITIAL CHECKED BY GIFA								
31/01/23 KB					CH		152	8 m²
SUITABLEY SCALEAS SHEET REV								
S4		tage 3		inc	dicated	d	A2	PI







	Servi	Level		
MXTXH(m)	Ground	Red	10	
34×68×40	1	0		
34×75×40	4	0		
34×99×40		0		
3.4 x 12.3 x 4.0	18	12	3	
			-	

First Floor GEA: 1065m²

Rev	Description	By	Onk	Date
P4	Updates to the Accommodation schedule Colour Legend	СН	AB	23/01/23
PS	Updates following-comments from AW on 24/01/2023	СН	AB.	24/01/20
P4.	Amended for Stage 2 Submission	KB.	AB	07/02/23
97	Updates following Stage 2 Submission	ra.	ĒΜ	15/02/20
Pik	Updated for RBA Stage 3	ĊН	All	15/03/20
19	Stairs to have 1200mm clear width	СН	AB.	11/04/20
P10	Updated North Arow	Ċн	AB	02/05/20

DarwinGroup

Kings Lynn Health Hub

ADDRESS Nor-Duse Way, Single Lyen, Harhole, PEXD SET

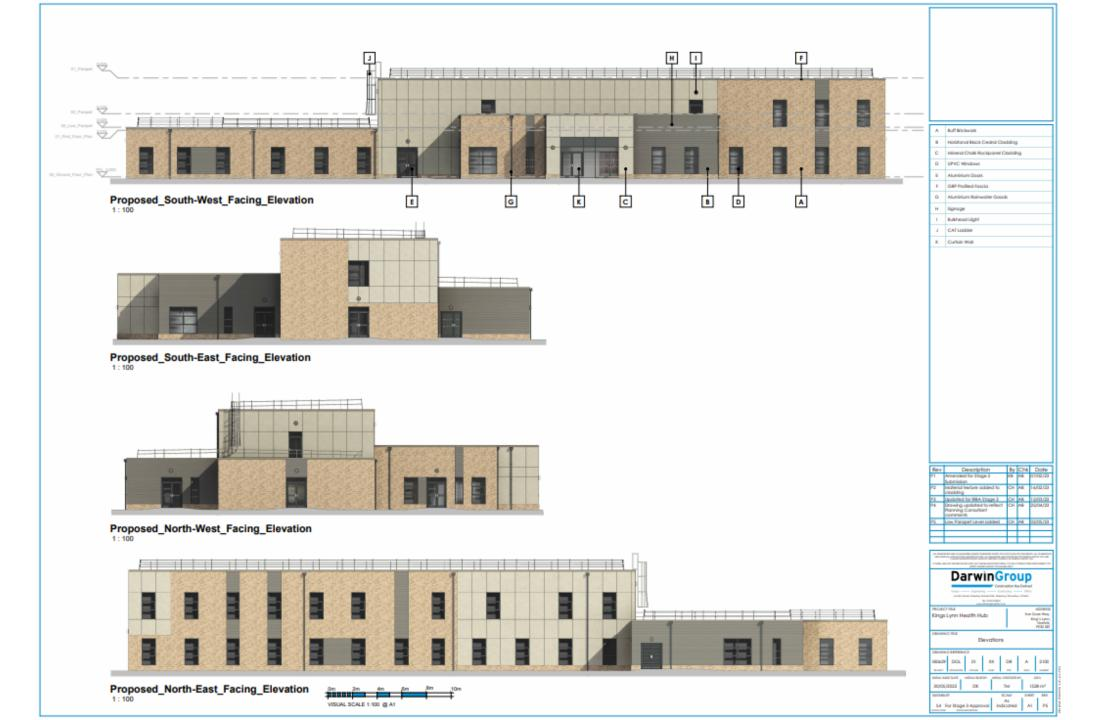
General_Arrangement_First_Floor 30/05/9022 DK St For Stage 3 Approval indicated A1 P10

01	FI	rst	F	00	rı	ы	ar	٦
1:	100				_			

VISUAL SCALE 1:100 @ A1

Department Key:

Circulation
Primary Care Office Accommodation
Glish Materially
Glish Physiotherapy
Strand Spaces
Staff Accommodation





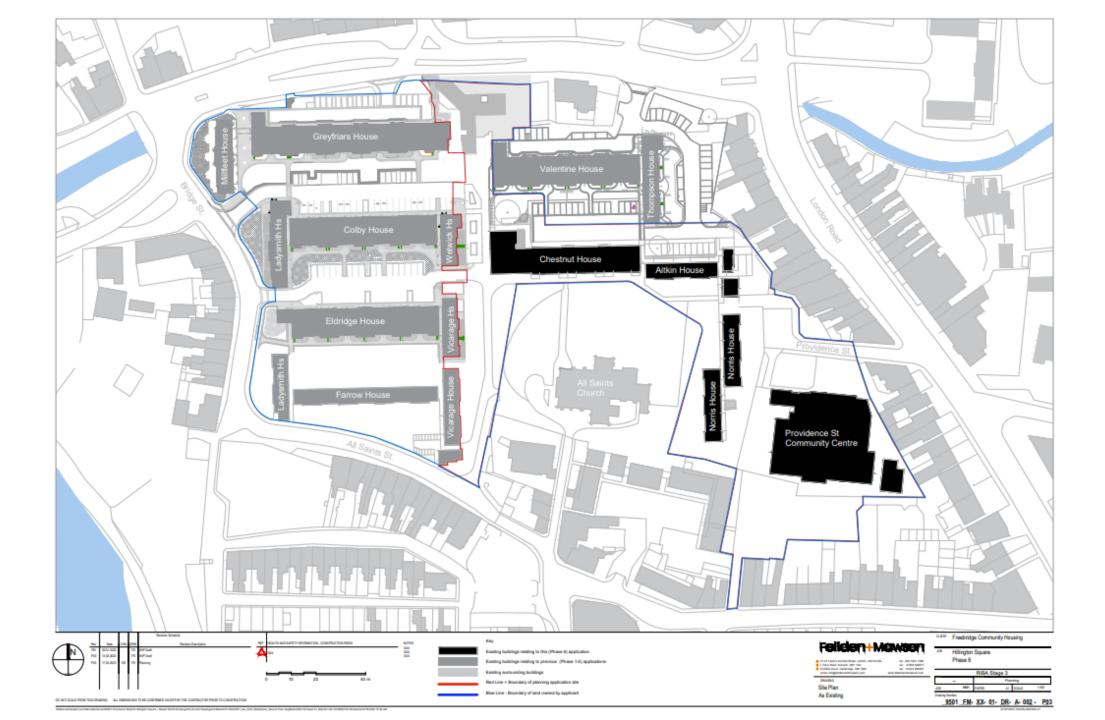


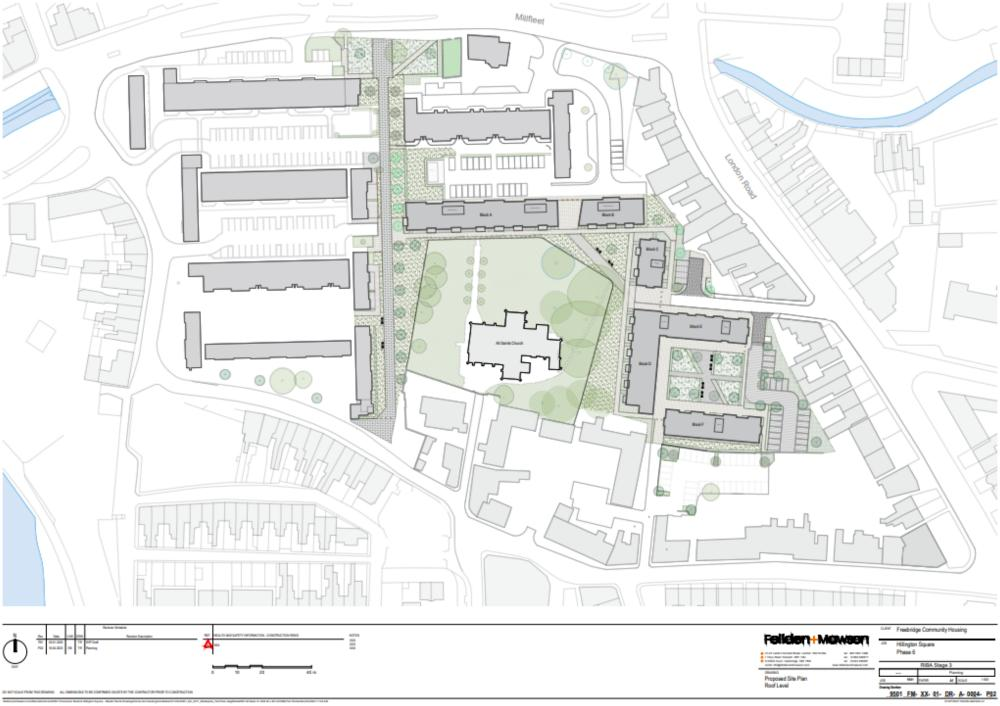






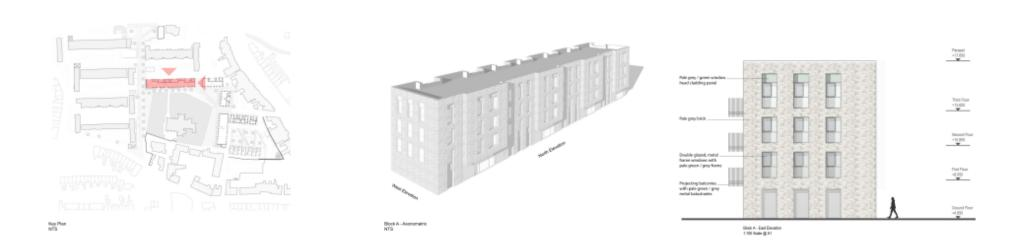
23/01023/FM







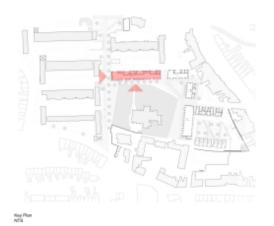
Book K.-Noth Circuitor 1: IIII Books (B.K)







Block A - South Elevation 1@100 Soute @ A1



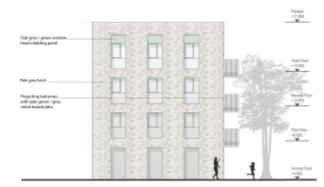




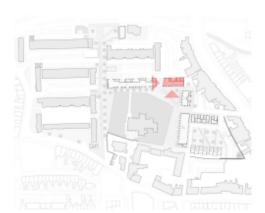
Block A - West Elevation 1:108 Scale @ A1







Stock B - Ward Devotion 1:101 Scale





Block B - Axenematric NTS



Key Plan NTS

Feilden+Mawson

Proposed South & West Elevations

Block B

9501- FM- XX- 00- DR- A-303- P02

CHINY Freebridge Community Housing

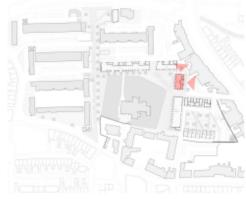
DONOT SOALETTON THIS DRAWNS. ALL IMPASSING TO BE CONTINUED ON SITE OF THE CONTINUE THE CONTINUE



Block G - North Stereiten 1:108 @ A1



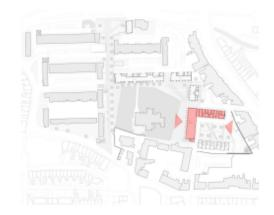
Block G - East Sensiten 1:108 @ A1



Key Plan NTS







Key Plan NTS



Block D - Asonometric NTS



Block D - Asonometric NTS



Block D.& E - East Elevation 1:101 Scale



Block D - West Elevation 1:100 Scale



Feilden+Mawson

Black D & E Proposed East and West Elevations ILIEN Freebridge Community Housing

III Hillington Square
Phase 6

RBA Stage 3

- Previous
All Parks of India of India

SHALL SHALL FROM THIS SHARRING ALL DAM/HOUGH TO HE CONTROL OF HEIGH THE HOUR TO CONSTRUCTOR





Feilden+Mawson 2.00 Hillington Square Phase 6

View 1 -Aerial view over churchyard



E-ail		
	Iden+Mawsor	η.
	IGGI I WIGWISOI	

DIESE Freebridge Community Housing

Hillington Square Phase 6

RIBA Stage 3





Feilden+Mawson Hillington Square

+ 24.21 Lamels Constat Result Landon WCR6 RNL Ind.

1 Freely Made Morroom Ind. Ind.

6 CORton Court Combridge COT TON Ind.

	mase o			
		RIBA Stag	ge 3	
_			Planning	
308	1001	FARER	900.0	

DIRECT Freebridge Community Housing















